Mapping





MAP EXTRACT

Scale 1:10,000

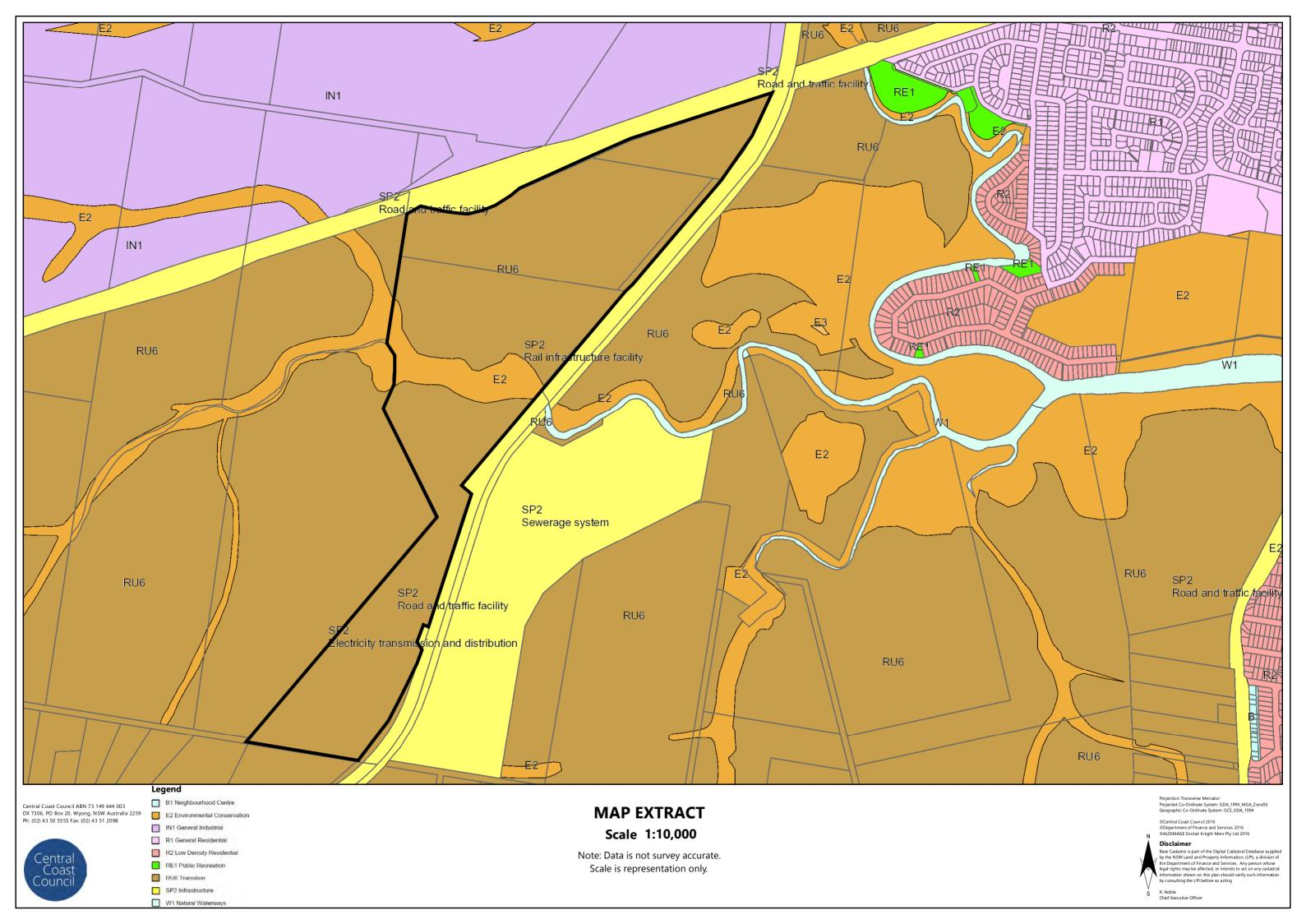
Note: Data is not survey accurate. Scale is representation only. Pro jection: Transverse Mercator Pro jected Co-Ordinate System: GDA_1994_MGA_Zone56 Geographic Co-Ordinate System: GCS_GDA_1994

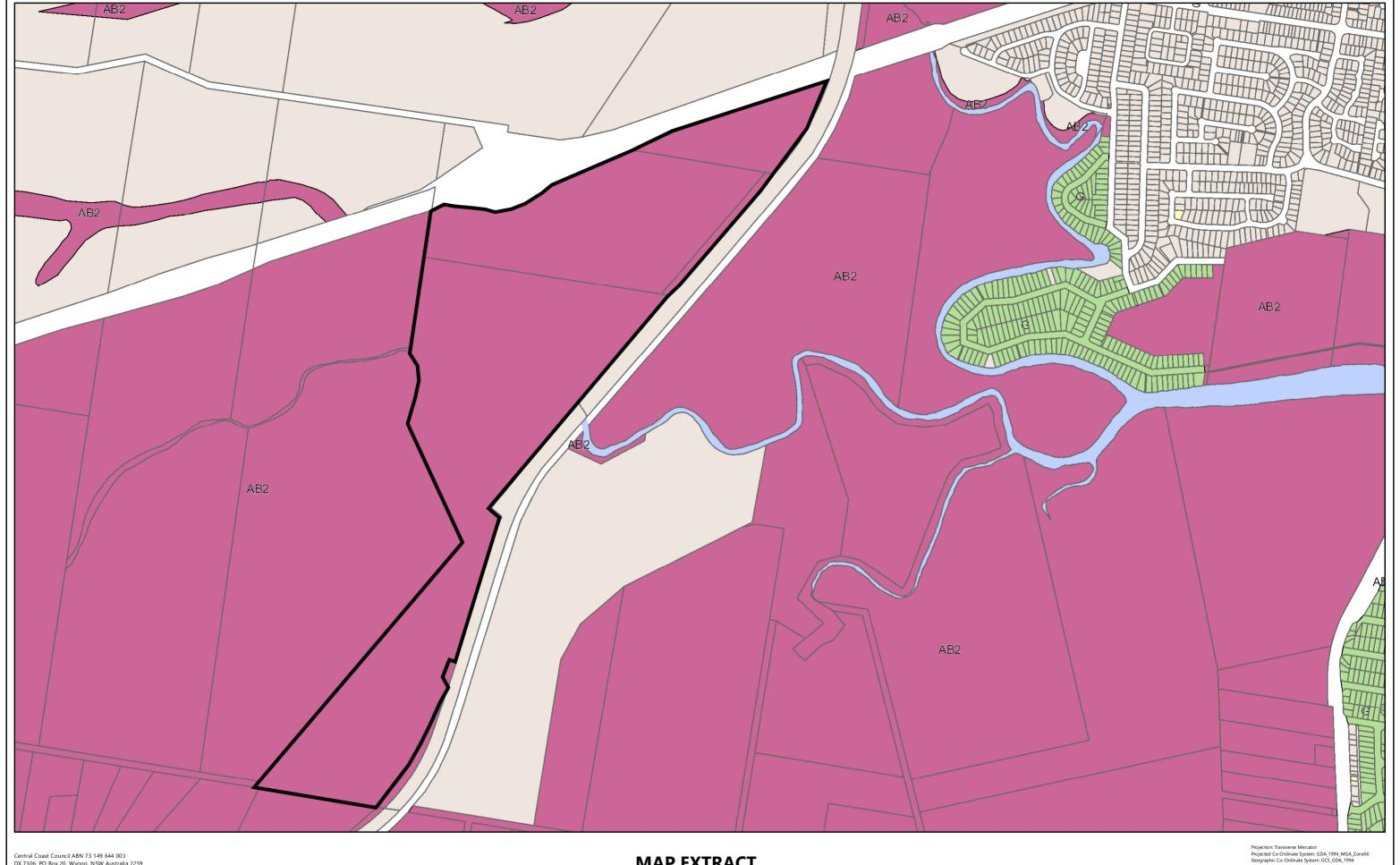
OCentral Coast Council 2016
ODepartment of Finance and Services 2016

Dis cla im er

se Cadastre is part of the Digital Cadastral Database supplied the NSW Land and Property In formation, (LPI), a division of Department of Finance and Services. Any person whose all rights may be affected, or intends to act on any cadastral ormation shown on this plan should verify such information

R. Noble







Legend

450m2 (G)

40 ha (AB2)

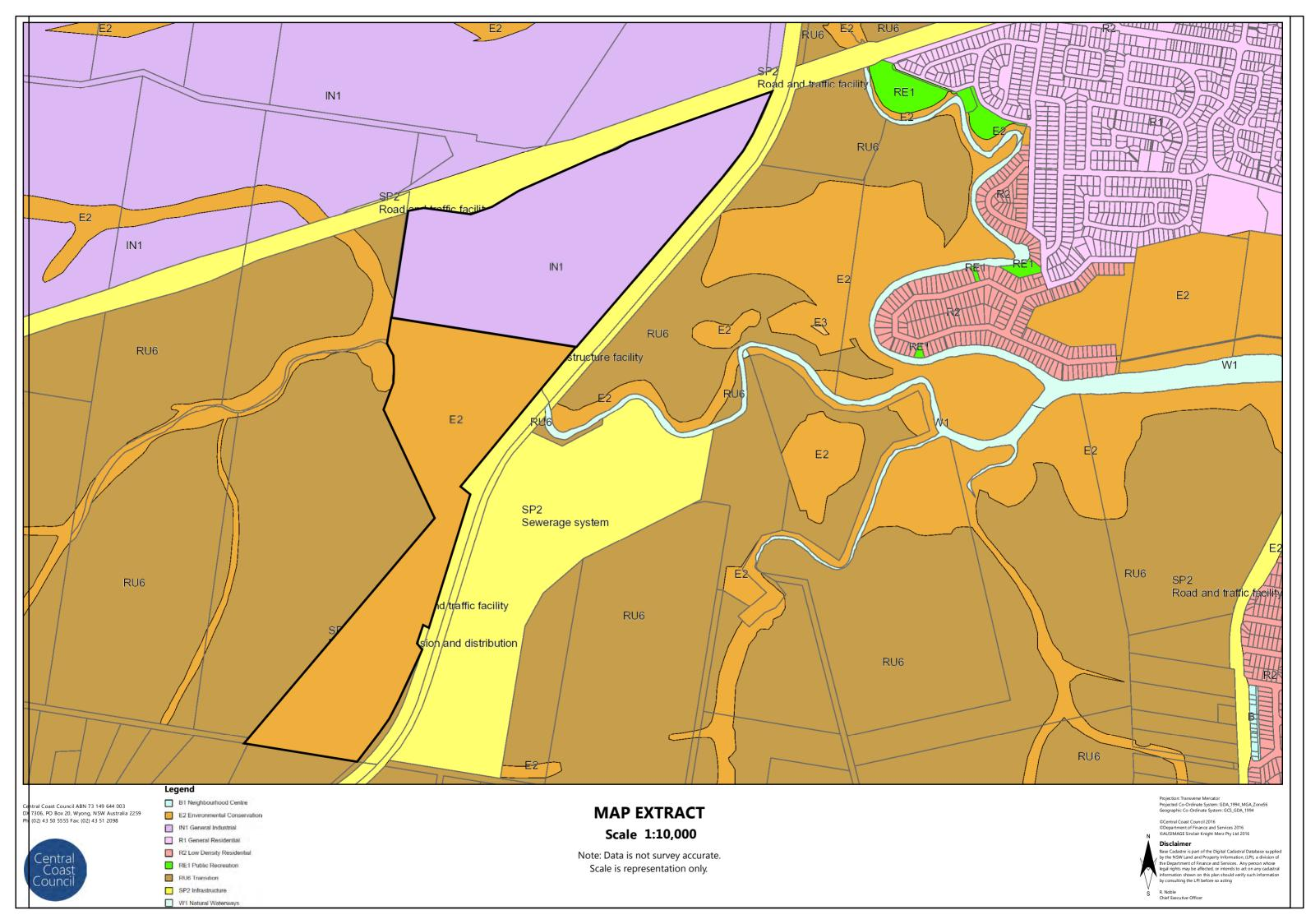
MAP EXTRACT Scale 1:10,000

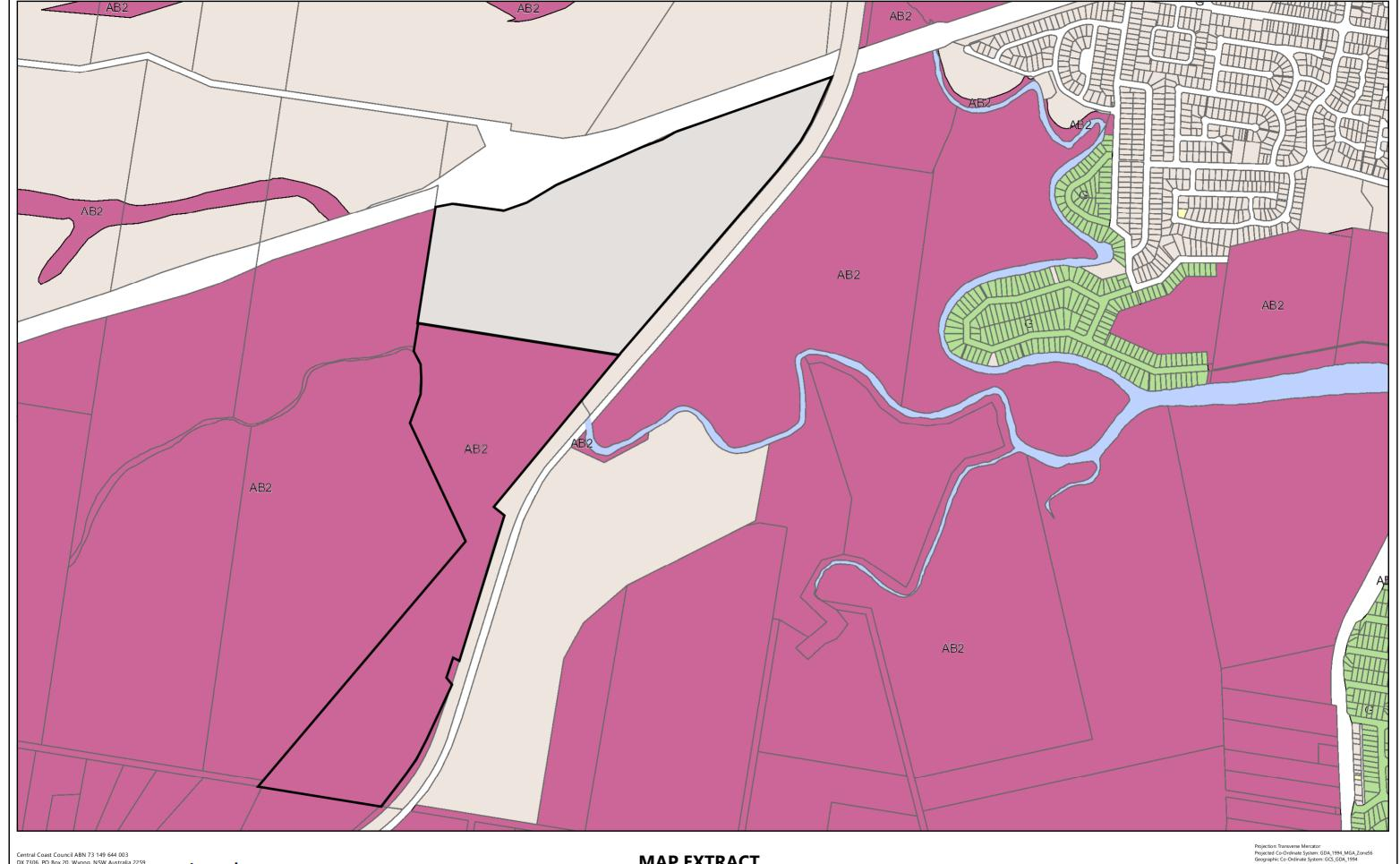
Note: Data is not survey accurate. Scale is representation only.

©Central Coast Council 2016 ©Department of Finance and Services 2016 ©AUSIMAGE Sinclair Knight Merz Pty Ltd 2016



Base Cadastre is part of the Digital Cadastral Database supplied by the NSW Land and Property Information, (LPI), a division of the Department of Finance and Services. Any person whose legal rights may be affected, or intends to act on any cadastral information shown on this plan should verify such information by consulting the LPI before so acting







Legend

450m2 (G)

40 ha (AB2)

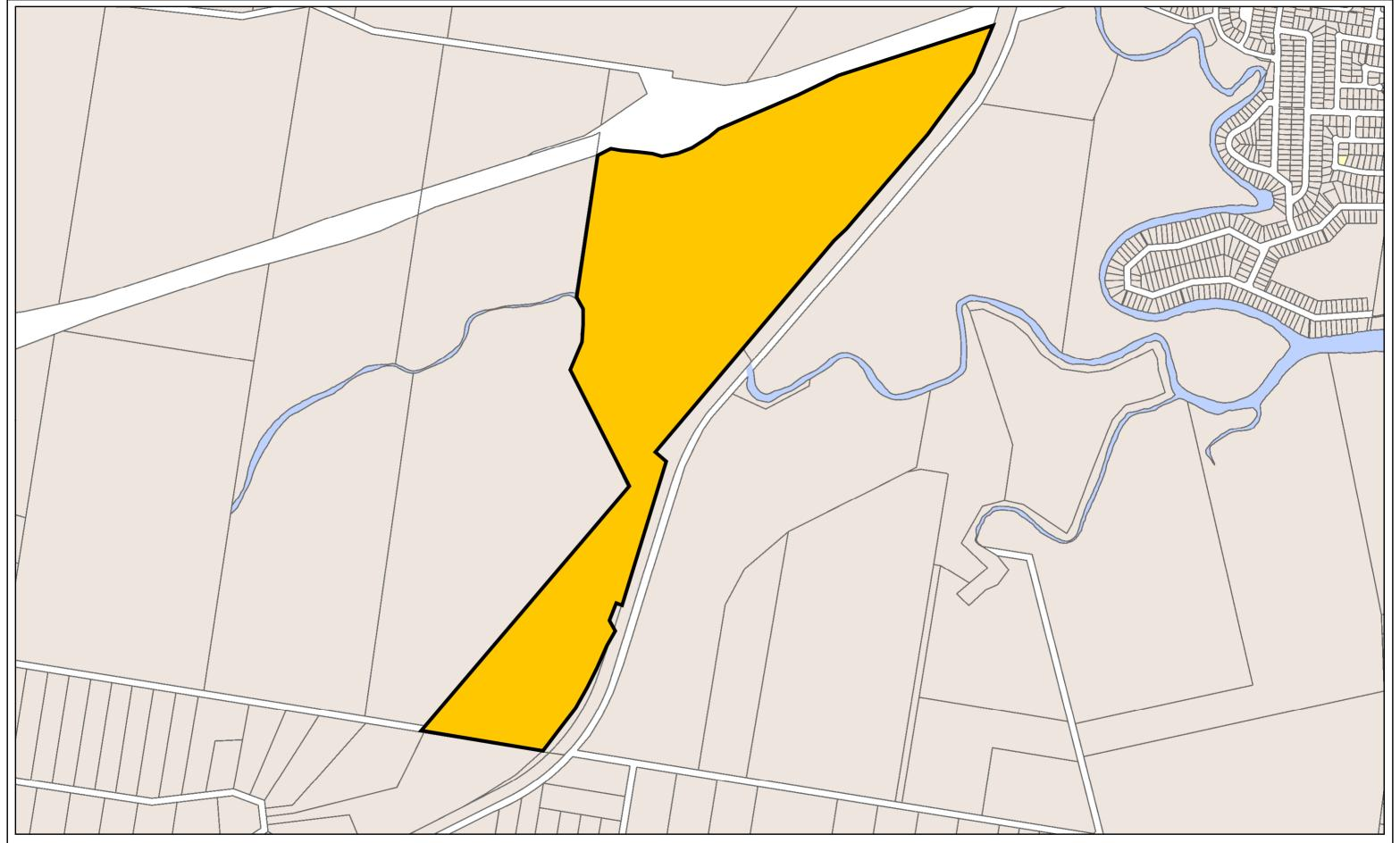
MAP EXTRACT Scale 1:10,000

Note: Data is not survey accurate. Scale is representation only.

©Central Coast Council 2016 ©Department of Finance and Services 2016 ©AUSIMAGE Sinclair Knight Merz Pty Ltd 2016



Base Cadastre is part of the Digital Cadastral Database supplied by the NSW Land and Property Information, (LPI), a division of the Department of Finance and Services. Any person whose legal rights may be affected, or intends to act on any cadastral information shown on this plan should verify such information by consulting the LPI before so acting





Urban Release Area

MAP EXTRACT

Scale 1:10,000

Note: Data is not survey accurate. Scale is representation only.

Projection: Transverse Mercator Projected Co-Ordinate System: GDA_1994_MGA_Zone56 Geographic Co-Ordinate System: GCS_GDA_1994

©Central Coast Council 2016 ©Department of Finance and Services 2016 ©AUSIMAGE Sinclair Knight Merz Pty Ltd 2016



Base Cadastre is part of the Digital Cadastral Database supplied by the NSW Land and Property Information (LPI), a division of the Department of Finance and Services. Any person whose legal rights may be affected, or intends to act on any cadastral information shown on this plan should verify such information by consulting the LPI before so acting